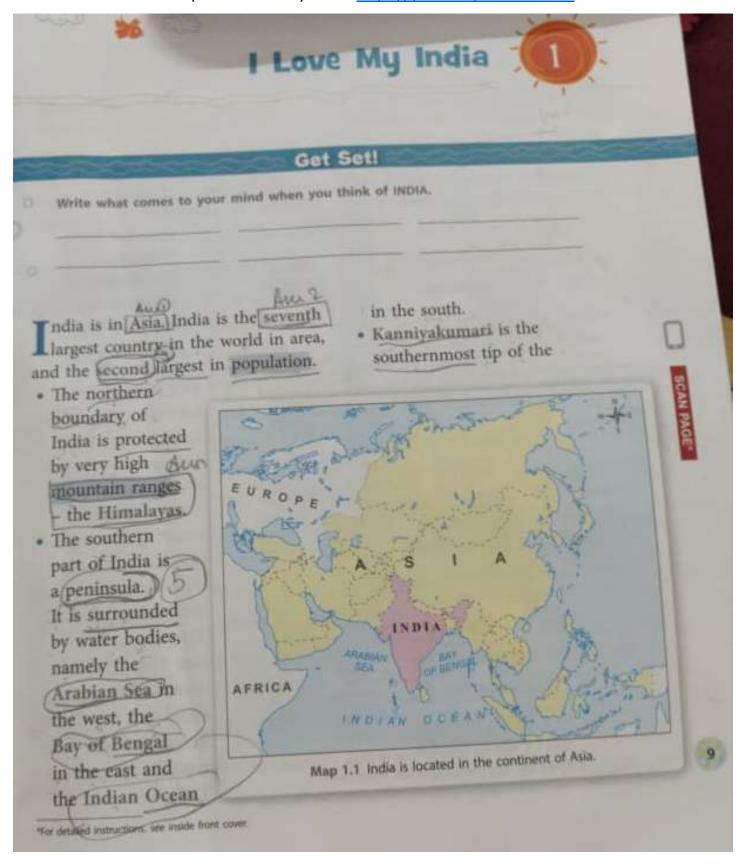
Worksheet 10 Subject: - Social Studies Class: - IV Teacher: - Mrs. Monika

Name: \_\_\_\_\_ Class & Sec: \_\_\_\_\_ Roll No. \_\_\_\_ Date: 20.05.2020


Chapter 1: I love My India "https://youtu.be/KvAFLen2sUs"





This is the famous Vivekananda Rock Memorial at Kanniyukumari (Tamii Nadu).

mainland of India. However, the southernmost tip of the country is



The boundary between India and Pakingan is called Radcliffe Line.

Indira Point. It is in Andaman and Nicobar Islands. Locate these places in Map 1.2.

 India shares land boundaries with Pakistan, Afghanistan, China, Nepal, Bhutan,

> Myanmar and Bangladesh.

 Our neighbours across the sea are Sri Lanka and Maldives.

# POLITICAL

India became an independent country on 15 August 1947. Today India is a union of 28 states and nine Union Territories, including the National Capital Territory of Delhi (see Map 1.2). The names of all the states and the Union Territories, and their capitals, are given in Table 1.1.

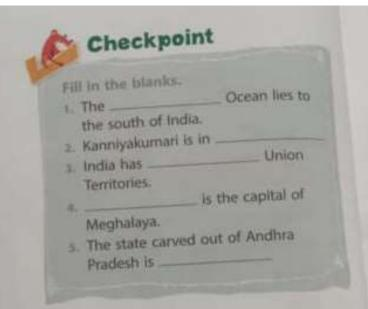


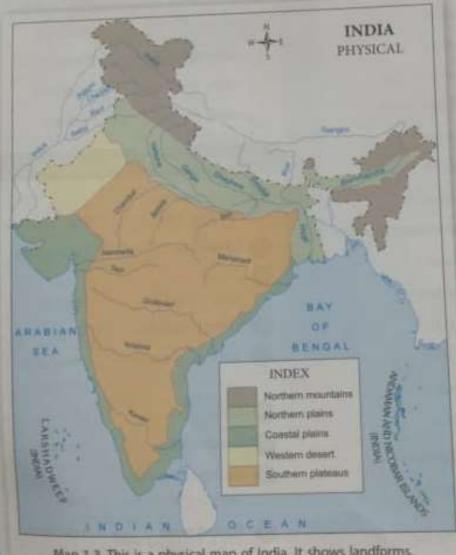
Map 1.2 This is a political map of India. It shows the states and the Union Territories.

	-		The state of	-
	-DE-	Table 1.1 STATES AND UNION T		apital
	State	Capital	State	
	Andhra Pradesh	Amaravati	Rajastnan	Jaipur Gangtok
	Arunachal Pradesh	Itanagar	Tamil Nadu	Chennal
	Assam	Dispur	Telangana Telangana	Hyderabad
	Bihar	Patria	1 Tripura	Agartala
9	Chhattisgarh	Raipur	Uttarakhand	Dehra Dun
	Goa	Panaji Gandhinagar	Uttar Pradesh	Lucknow
2	Gujarat	Chandigarh*	West Bengal	Kolkata
	Haryana	Shimla	Union Territory	Capital
	Himachal Pradesh	Ranchi		
9	Jharkhand	Bengaluru	Andaman and     Nicobar Islands	Port Blair
	Karnataka	Thiruvananthapuram	Chandigarh	Chandigarh
	Kerala	Bhopal	Dadra and	
9	Madhya Pradesh	Mumbai	Nagar Haveli	Silvassa
0	Maharashtra		Daman and Diu	Daman
9	Manipur	Imphal	Jammu & Kashm	ir Srinagar;
0	Meghalaya	Shillong		Jammu*
0	Mizoram	Aizawl	6 Ladakh	Leh
0	Nagaland	Kohima	Lakshadweep	Kavaratti
D	Odisha	Bhubaneswar	National Capital	A CONTRACTOR OF THE PARTY OF TH
0	Punjab	Chandigarh*	Territory of Del	
	nandigarh is a Union Ter	ntory and the capital of	Puducherry  * Srinagar is the summit winter capital.	Puducherry er capital. Jammu is t

Here are a few more facts,

- Rajasthan is the largest state in area. Goa is the smallest.
- · The seven states in north-eastern India are called the Seven Sisters. These are Arunachal Pradesh, Assam, Manipur, Meghalaya, Mizoram, Nagaland and Tripura.
- Telangana was carved out of Andhra Pradesh. Hyderabad is the capital of Telangana. Amaravati is the capital of Andhra Pradesh.



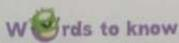


Map 1.3 This is a physical map of India. It shows landforms.

### PHYSICAL DIVISIONS

The landforms of our country vary from place to place. India can be broadly divided into five physical divisions (see Map 1.3).

- · The northern mountains
- · The plains northern and coastal
- · The western desert
- · The southern plateaus
- · The islands We will read about these physical divisions in the next four lessons.




population mountain range mainland

the total number of people living in a country

a group of mountains

the major part of a country that does not include the islands



- India is located in Asia. It is surrounded by the Himalayas and three large
- Pakistan, Afghanistan, China, Nepal, Bhutan, Myanmar, Bangladesh, Sri Lanka and Maldives are our neighbours.
- There are 28 states and nine Union Territories in India.
- India can be divided into five physical divisions the northern mountains, the northern and coastal plains, the western desert, the southern plateaus and the islands.

Read and answer					
A Tick ( ) the correct answers.					
t. Which is the southernmost tip of India?  a. Kerala b. Indira Point	- 2 11111121111	d. New Delhi			
out the of these countries is not one of o	ur neighbours?	d. Bhutan			
Bow many states are there in India?	_ c. 25 —	d. 28			
Kavaratti is the capital of which Union To     B. Puducherry	C Chombarton	d. Kerala			
The underlined word in each sentence	e is incorrect. Write the c	orrect word.			
1. India is in Africa.					
The northern boundary of India is protected by the Alps.					
Silvassa is the capital of both Punjab and Haryana.					
4. Maharashtra is the largest state of India	L:				
s. The capital of Telangana is Amaravati.	_				

#### C Answer these questions.

- 2. Write the names of the water bodies that surround India.
- 2. Write the names of any five of our neighbouring countries.
- Which Union Territory has got two capitals?
- 4. Write the names of the Seven Sisters: In which part of India are they located?
- s. What are the five physical divisions of India?

#### D Think and answer.

Why does the capital of Jammu & Kashmir shift from Srinagar to Jammu in winter?

R



G

A

8

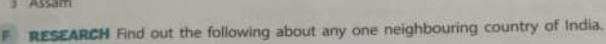


## Do and learn

WORD PUZZLE Fill in the word puzzle with the capitals of the given states and Union Territories. b

#### ACROSS

- Jharkhand
- Chhattisgarh
- Andaman and Nicobar Islands
- 1 Dadra and Nagar Haveli
- Kamataka
- Assam



- its capital
- · a famous monument

- the language spoken
- a popular festival celebrated
- MAP WORK Mark and label these places on the map of India given on page 133.
- the state carved out of Andhra Pradesh
- 3. the southernmost tip of the mainland

the capital of India

- 4. the group of islands in the Bay of Bengal
- WEBLINK To attempt a quiz on India, visit rsgr.in/bss401.
- VALUE How will you show that you love your country?
  - By keeping it clean.

Q1: Answer t	hese o	uestions:
--------------	--------	-----------

1) Write the names of the water bodies that surround India.

Ans1: The water bodies that surround India are—

- 1. The Arabian Sea
- 2. The Bay of Bengal
- 3. The Indian Ocean
- 2) Write the names of any five of our neighbouring countries.

Ans2: Five of our neighbouring countries are:

- 1. Pakistan
- 2. China
- 3. Nepal
- 4. Bhutan
- 5. Bangladesh
- 3) Which Union territory has got two capitals?

Ans3: Jammu and Kashmir has got two capitals. The two capitals are Jammu and Srinagar

4) Write the names of the "Seven Sisters". In which part of India are they located?

Ans4: The "Seven Sisters' are-

- 1. Arunachal Pradesh
- 2. Assam
- 3. Manipur
- 4. Meghalaya
- 5. Mizoram
- 6. Nagaland
- 7. Tripura

They are located in the north eastern part of India.

5) What are the five physical divisions of India?

Ans5: The five physical divisions of India are

- 1. The Northern Mountains
- 2. The Plains Northern and Coastal
- 3. The Western Desert
- 4. The Southern Plateau
- 5. The Islands

Q6: Define the following terms:

- 1) Population the total number of people living in a country
- 2) Mountain Range a group of mountains
- 3) Mainland the major part of a country that does not include the islands

QA: Tick ( $\sqrt{}$ ) the correct answer:

- 1) -b
- 2) a
- 3) d
- 4) c

QB:

- 1) Asia
- 2) Himalayas
- 3) Chandigarh
- 4) Rajasthan
- 5) Hyderabad